## BSA Northern Tier Troop 264, Brookeville-Olney, MD

## E062811A Crew "A"

June 27 to July 6, 2011

Parts 1 - 2 - 3 -

**Day 1** Rosa Parks Middle School, 3:15 AM, June 27, 2011, awaiting bus to BWI







Charter bus to...

ſ,












Ely, Minnesota

















Lunchtime outside the Wolf Center





Running with the wolves











Incoming accommodations for each crew (the muffins)





MAL N

Gear check-out for Crew A. Interpreter Tim B. in red.

Crew B gear check-out

det.

SALL DE CARLES

194













Crew D – Food from the commissary

1







Crew B, waiting for the Trading Post to open

....







June 29 – Loading up, to breakfast!

After breakfast, Crew A is the first to sign out canoes...

\*10 × + 15














Crew A is the first on the water that day – To Prairie Portage, Ontario!

we no nal





45 lb. Kevlar canoes – see the sun shining through!

















In Quetico Provincial Park...





"Yellow Brick Road" ... a rare sand beach. Lunchtime!



One of the better portage trails in Quetico!



11

C02

We-D

6









Stream at the north end of Burke Lake











Portage from unnamed lake to North Bay (Basswood Lake)

Gary and a whale











Channel at north end of North Bay











Crossing the beaver dam meant unloading our packs (sinking into the,muck as we did so), lifting the cance up, and replacing the packs in the cances.

1

















 $2^{nd}$  beaver dam – I stepped in a big hole crossing it and was in water up to my chest!

Portage at far end – Here Conor developed a severe headache. So we returned to the nearest campsite, back at North Bay. That meant going back across the beaver dams. Gary stepped in the same hole I did coming up and it was there I lost my sunglasses, while helping Gary out, to the benefit of some lucky beaver.































Bear bags





June 30 -- Breakfast

AIPS






Back across the two beaver dams...
















Western portage out of the lake -- 76 rods (not the same one that we turned around at yesterday)



To unnamed lake












Mud on portage trail






Portage to Dell Lake












100 rod portage through swamp area (to Grey Lake)

Tim is carrying the canoe

Hip deep mud if you step in the wrong place



Watch where you step in the swamp!





























Lunch break at end of Yum Yum portage











Campsite on Kahshawpiwi Lake

100 C






























## To Part 2 – Days 4 and 5, July 1 and 2, 2011